Reference: PDD-21-2023

THE CORPORATION OF HALDIMAND COUNTY

By-law Number -HC/23

Being a by-law to further amend Zoning By-law HC 1-2020, as amended – mapping update – Hagersville

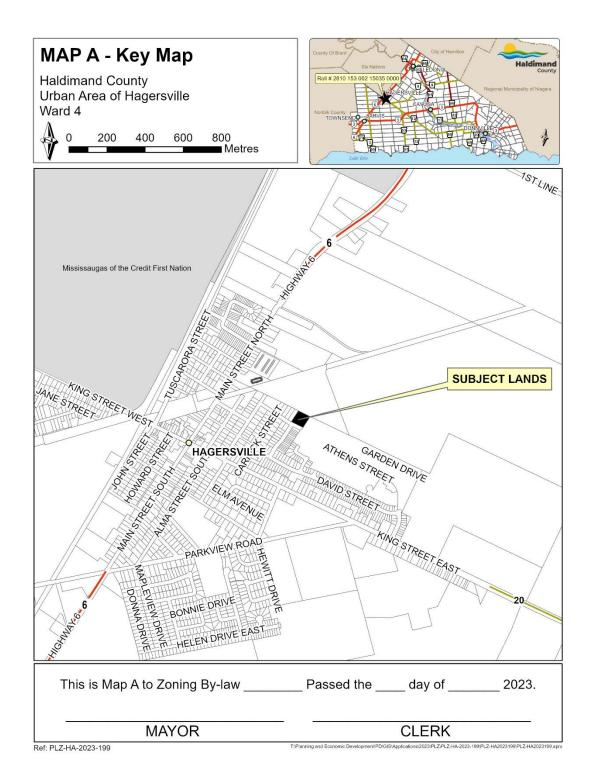
WHEREAS Haldimand County is authorized to enact this by-law, by virtue of the provisions of Section 34 of the *Planning Act*, R.S.O. 1990, CHAPTER P.13, as amended;


AND WHEREAS this by-law conforms to the Haldimand County Official Plan,

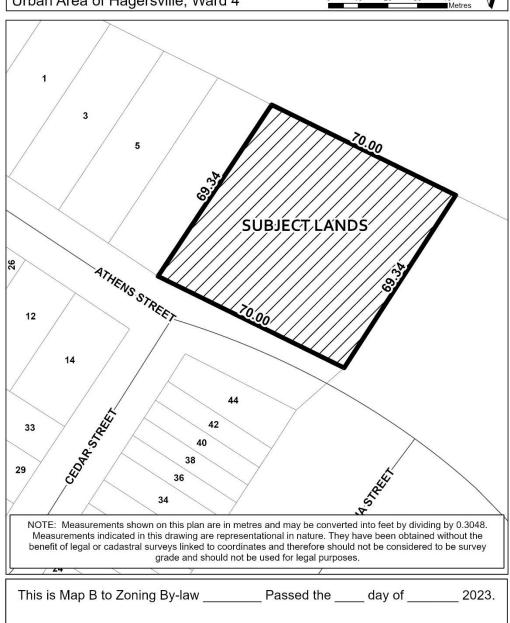
NOW THEREFORE, the Council of The Corporation of Haldimand County enacts as follows:

- 1. **THAT** this by-law shall apply to lands described as Plan 141, Block 14, Hagersville, Geographic Township of Oneida, Haldimand County and shown on Maps "A" and "B" attached to and forming part of this by-law.
- THAT Schedule "A" of By-law HC 1-2020, as amended, is hereby further amended by changing the zoning of the subject lands identified on Map "A" and Map "B" (attached to and forming part of this By-law) from Open Space (OS) Zone to Community Institutional (IC) Zone.
- 3. **THAT** this by-law shall come into force in accordance with the provisions of the *Planning Act*.

ENACTED this 18th day of December, 2023.







Ref: PLZ-HA-2023-199

MAYOR

CLERK

PURPOSE AND EFFECT OF BY-LAW -HC/23

The subject lands are legally described as Plan 141, Block 14, Hagersville, Geographic Township of Oneida, Haldimand County. The subject lands function as part of the community park known as Grant Kett Park.

The purpose of this by-law is to rezone the subject land from Open Space (OS) zone to Community Institutional (IC) in accordance with the use and function of the property, and to establish a single zone for the entirety of the park lands.

Report Number: PDD-21-2023

Roll No. 2810 153002150350000 File No. PLZ-HA-2023-199