Reference: PDD-54-2021

THE CORPORATION OF HALDIMAND COUNTY

By-law Number -HC/21

Being a by-law to amend Zoning By-law HC 1-2020 to update mapping for the property known as 70 Haldimand Road 20, Hagersville

WHEREAS Haldimand County is authorized to enact this by-law, by virtue of the provisions of Section 34 of the *Planning Act*, R.S.O. 1990,C. P13, as amended;

AND WHEREAS this by-law conforms to the Haldimand County Official Plan,

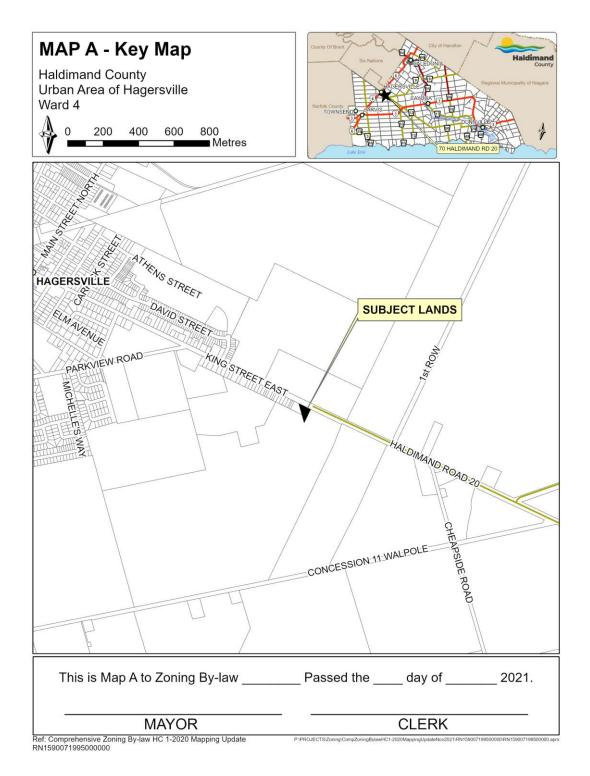
NOW THEREFORE, the Council of The Corporation of Haldimand County enacts as follows:


- THAT Schedule "A" of By-law HC 1-2020, as amended, is hereby further amended by changing the zoning on subject lands on Map "A" and Map "B" (attached to and forming part of this by-law) from Agricultural (A) Zone to Urban Residential Type 1 (R1-A) zone.
- 2. **AND THAT** this by-law shall come into force and effect on the date of passing.

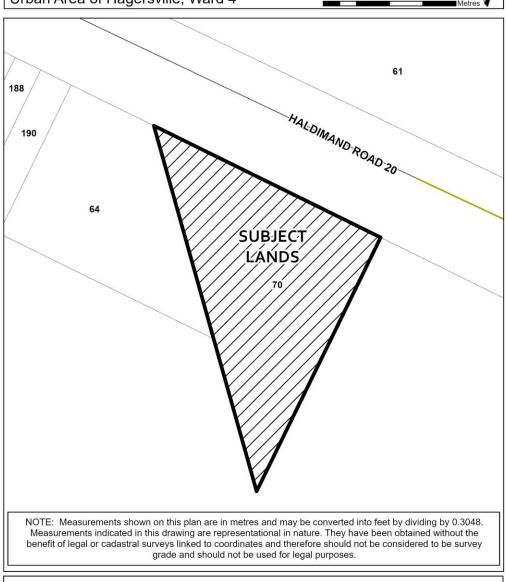
READ a first and second time this 13th day of December, 2021.

READ a third time and finally passed this 13th day of December, 2021.

MAYOR		
DEPUTY CLERK		







This is Map B to Zoning By-law	_ Passed the _	day of	_ 2021.
MAYOR	CLERK		_

Ref: Comprehensive Zoning By-law HC 1-2020 Mapping Update RN 159007199500000

PURPOSE AND EFFECT OF BY-LAW -HC/21

The subject lands are legally described as Concession 12 Part Lot 18, Geographic Township of Walpole and known municipally at 70 Haldimand Road 20, Hagersville.

The purpose of this by-law is to rezone the subject lands from Agricultural (A) Zone to Urban Residential Type 1 (R1-A) zone to reflect the function of the parcel.

Report Number: PDD-54-2021

Roll No.: 2810159007199500000