THE CORPORATION OF HALDIMAND COUNTY

By-law Number	HC/21
---------------	-------

Being a by-law to amend Zoning By-law HC 1-2020 by Haldimand County.

WHEREAS Haldimand County is authorized to enact this by-law, by virtue of the provisions of Section 34 of the *Planning Act*, R.S.O. 1990,C. P13, as amended;

AND WHEREAS this by-law conforms to the Haldimand County Official Plan;

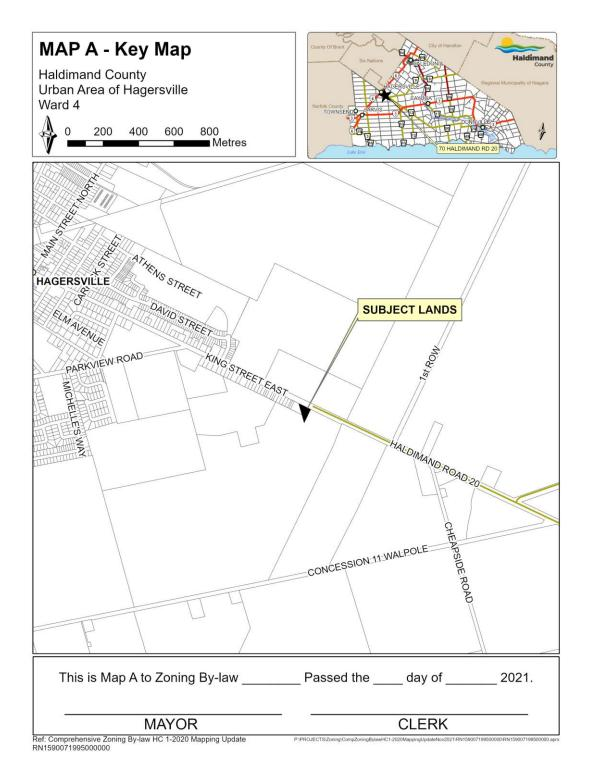
NOW THEREFORE, the Council of The Corporation of Haldimand County enacts as follows:


- 1. **THAT** Schedule "A" of By-Law HC 1-2020, as amended, is hereby further amended by changing the zoning on subject lands on Map "A" and Map "B" (attached to and forming part of this By-Law) from Agricultural (A) *Zone* to Urban Residential Type 1 (R1-A) *zone*.
- 2. That the effective date of this By-law shall be the date of passage thereof.

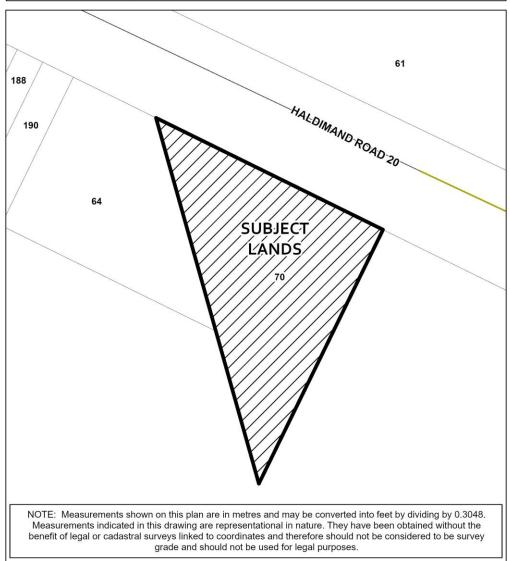
READ a first and second time this 13th day of December, 2021.

READ a third time and finally passed this 13th day of December, 2021.

MAYOR		
CLERK		







This is Map B to Zoning By-law _____ Passed the ____ day of ____ 2021.

MAYOR CLERK

Ref: Comprehensive Zoning By-law HC 1-2020 Mapping Update RN 159007199500000

PURPOSE AND EFFECT OF BY-LAW _____/21

The subject lands are legally described as Concession 12 Part Lot 18, Geographic Township of Walpole and known municipally at 70 Haldimand Road 20, Hagersville.

The purpose of this by-law is to rezone the subject lands from Agricultural (A) Zone to Urban Residential Type 1 (R1-A) zone to reflect the function of the parcel.

Report Number: PDD-54-2021

Roll No.: 2810159007199500000