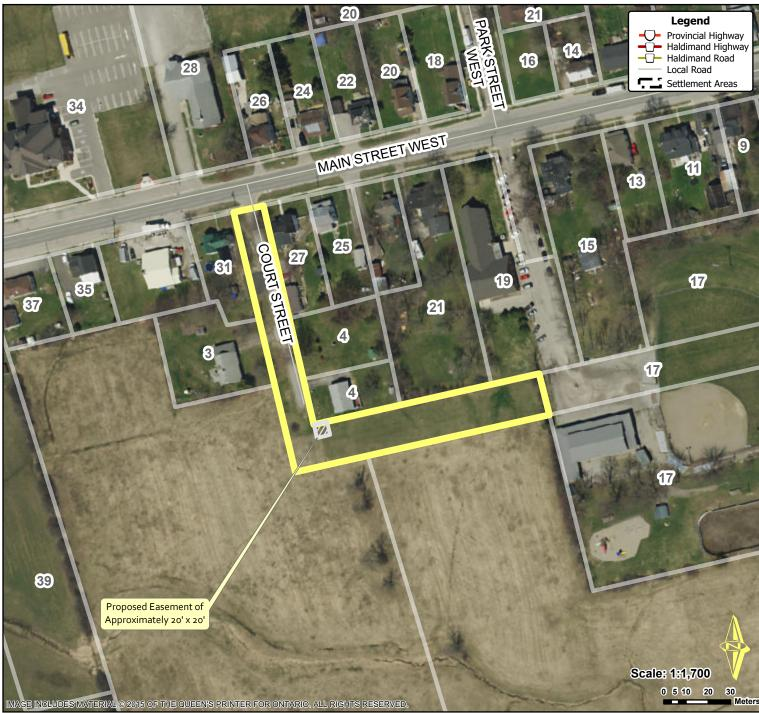
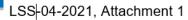
## **KWIC Internet Easement**



PREPARED BY HALDIMAND COUNTY PLANNING & ECONOMIC DEVELOPMENT DEPARTMENT, GIS & GRAPHICS SECTION. Mar 2021

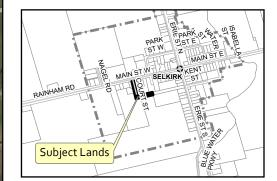


Haldimand County

Location:

COURT STREET AND KENT STREET UNOPENED ROAD GEOGRAPHIC TOWNSHIP OF WALPOLE WARD 1

HALDIMAND COUNTY, IT'S EMPLOYEES, OFFICERS AND AGENTS ARE NOT RESPONSIBLE FOR ANY ERRORS, OMISSIONS OR INACCURACIES WHETHER DUE TO THEIR OWN NEGLIGENCE OR OTHERWISE. DO NOT USE FOR OPERATING MAP OR DESIGN PURPOSES. ALL INFORMATION TO BE VERIFIED.





Path: P:\REQUEST\GISTickets\Ticket3634\KWICInternetEasement\KWICInternetEasement.aprx