### THE CORPORATION OF HALDIMAND COUNTY

By-law Number /18-SP

Being a by-law to amend Zoning By-law NE1-2000, as amended, of the City of Nanticoke in the name of 2593251 Ontario Inc. (WJ Moving & Storage).

WHEREAS Haldimand County is empowered to enact this by-law, by virtue of the provisions of Sections 34 and 41 of the *Planning Act*, R.S.O, 1990, c. P. 13, as amended;

AND WHEREAS this by-law conforms to the Haldimand County Official Plan;

# NOW THEREFORE, the Council of The Corporation of Haldimand County enacts as follows:

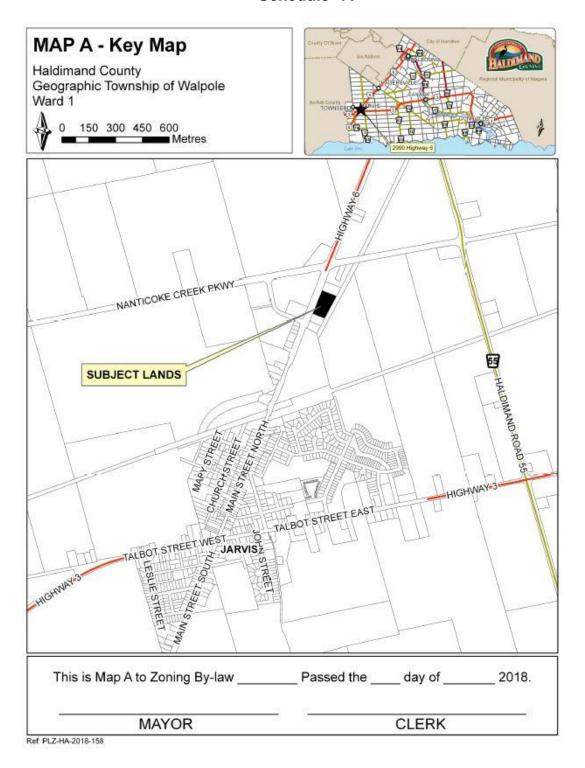
- 1. **THAT** Schedule "A3" to Zoning By-law NE 1-2000, as amended, is hereby amended by identifying as having reference to those lands described as Walpole Concession 8 Part Lot 5, Irregular, Haldimand County, and being shown on Maps 'A' and 'B' attached hereto to form part of this By-law, are hereby declared as a Site Plan Control area and shall be subject to the provisions of Section 41 of the Planning Act, R.S.O. 1990, Chapter P 13, as amended;
- 2. **THAT** all development on said lands shall be subject to and in accordance with a site plan agreement, if required, pursuant to Section 41 of the *Planning Act*, R.S.O. 1990, Chapter P.13, as amended;
- 3. **THAT** the General Manager of Community and Development Services/Deputy CAO, or designate, is hereby delegated the power and authority of the Council of The Corporation of Haldimand, as granted under Section 41 of the Planning Act, R.S.O. 1990, Chapter P. 13 as amended;
- 4. **AND THAT** this by-law shall become effective from and after the date of passing thereof.

READ a first and second time this 17<sup>th</sup> day of December, 2018.

READ a third time and finally passed this 17<sup>th</sup> day of December, 2018.


MAYOR			
CLERK			

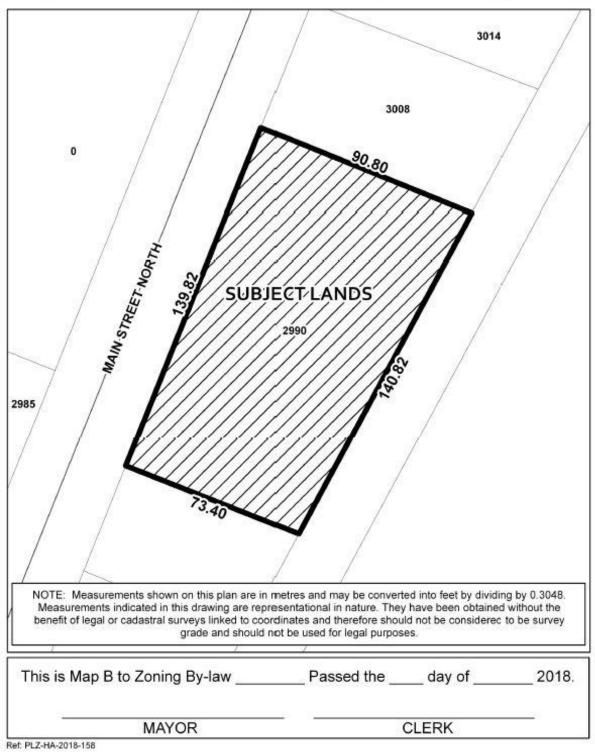
## Schedule "A"



# MAP B - Detail Map

Haldimand County
Geographic Township of Walpole, Ward 1





#### PURPOSE AND EFFECT OF BY-LAW

/18 - SP

This by-law affects lands located east of Highway 6 which are described as Walpole Concession 8 Part Lot 5, Irregular; known municipally as 2990 Highway 6; known municipally as 2990 Highway 6, Haldimand County.

The purpose of this by-law is to designate the subject lands as a Site Plan Control area. Site Plan Control will ensure that a review of any proposed development of redevelopment is undertaken by the County and issues such as drainage, access, parking, construction design standards and other matters as deemed appropriate by the County are adequately addressed.

Report Number: PD-39-2018

File No: PLZ-HA-2018-158
Related File No: PLOP-HA-2018-0157

Name: 2593251 Ontario Inc. (WJ Moving & Storage)

Roll No. 2810-332-005-04200-0000